
Page 1 of 8

NM-026 Drill Pad Arch (Map #1)



Shelter Arch Type:

Classification: Minor

Recorder: Larry Fogleman/Evelyn Johnson

Date: 2001 May

Span: 9 ft Height: 8 ft Separation: N/a

Latitude: 36.824332 Longitude: -107.873343



NM-039 Skyline Arch (Map #2)



Type: Pothole Arch Classification: Significant

Recorder: John Remakel/Chris Moore

Date: 2001 May 25 ft Span: Height: 5 ft Separation: N/a

Latitude: 36.812087 Longitude: -107.8708



NM-056 Beehive Arch (Map #3)




Type: Irregular Arch Classification: Miniature Recorder: Ted Dahlman Date: 2008 Apr

Span: 3 ft Height: 3 ft Separation: N/a Latitude: 36.8243 Longitude: -107.873301

Comments: Located behind NM-026 Drill

Pad Arch





Pothole Arch Type: Classification: Significant Recorder/ Photo: Larry Beck 2003 May Date: Span: 20 ft


Height: 20 ft Separation: N/a

Latitude: 36.809607 Longitude: -107.860991



Page 2 of 8

NM-104 (Map #5)



Type: Fin Arch Classification: Miniature Recorder: Larry Beck Date: 2003 May Span: 1.5 ft Height: 3.5 ft Separation: N/a Latitude: 36.78517 Longitude: -107.869349



NM-105 (Map #6)




Type: Abandoned Arch
Classification: Miniature
Recorder/Photo: Larry Beck
Date: 2003 May
Span: 2 ft
Height: 4 ft
Separation: N/a

Latitude: 36.790588 Longitude: -107.869104



NM-106 (Map #7)



Fin Arch Type: Classification: Minor Recorder: Larry Beck 2003 May Date: Span: 6 ft Height: 1.5 ft Separation: N/a Latitude: 36.78973 Longitude: -107.868067



NM-107 (Map #8)



Type: Fin Arch Classification: Minor Recorder: Larry Beck Date: 2008 Apr Span: 5.5 ft Height: 2.5 ft Separation: N/a Latitude: 36.78873 Longitude: -107.867508



Page 3 of 8

NM-108 (Map #9)




Type: Fin Arch Classification: Miniature Recorder: Larry Beck Date: 2003 May Span: 2 ft

Height: 2.5 ft Separation: N/a

Latitude: 36.789895 Longitude: -107.869739



NM-109 (Map #10)



Type: Alcove Arch Classification: Minor Recorder: Larry Beck 2003 May Date: Span: 8 ft Height: 3.5 ft

Separation: Latitude: 36.791193 Longitude: -107.868946

N/a



NM-115 (Map # 11)



Pillar Arch Type: Classification: Miniature Recorder: Larry Beck 2003 May Date: Span: 3 ft Height: 3 ft

Separation: N/a Latitude: 36.805389 Longitude: -107.858159



NM-366 (Map #12)



Type: Abandoned Arch

Classification: Minor

Recorder: Edward Kotyk Date: 2011 Aug 4.5 ft Span: 2 ft Height: Separation: N/a

Latitude: 36.805451 -107.858614 Longitude:

Comments: Two arches on the same

formation.



Page 4 of 8

NM-551 (Map # 13)



Type: Irregular Arch
Classification: Miniature
Recorder: Keith Lund
Date: 2017 July
Span: 3 ft

Span: 3 ft Height: 3 ft Separation: N/a

Latitude: 36.788396 Longitude: -107.870174



NM-591 (Map #14)



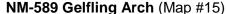
Type: Fin Arch
Classification: Miniature
Recorder: Edward Kotyk
Date: 2011 Aug

Span: 2 ft Height: 2.5 ft Separation: N/a

Latitude: 36.809583 Longitude: -107.861112

Comments: Several windows, all but one

are cracked.





Type: Fin Arch
Classification: Miniature
Recorder: Edward Kotyk
Date: 2011 May

Span: 3 ft Height: 2 ft Separation: N/a

Latitude: 36.789894 Longitude: -107.86823



NM-590 (Map # 16)



Type: Fin Arch
Classification: Miniature
Recorder: Edward Kotyk
Date: 2011 May
Span: 2.5 ft

Span: 2.5 f Height: 2 ft Separation: N/a

Latitude: 36.790031 Longitude: -107.868737



Page 5 of 8

NM-592 (Map # 17)




Type: Pothole Arch
Classification: Minor
Recorder: Edward Kotyk
Date: 2013 Sept

Span: 8 ft
Height: 4 ft
Separation: 0.5
Latitude: 36.8

Latitude: 36.811621 Longitude: -107.870029



NM-593 (Map # 18)



Type: Fin Arch
Classification: Minor
Recorder: Edward Kotyk
Date: 2013 Sept

Span: 2 ft
Height: 5 ft
Separation: N/a

Latitude: 36.813166 Longitude: -107.866562



NM-594 (Map # 19)



Type: Abandoned Arch

Classification: Minor Recorder: Edward Kotyk

Date: 2014 Mar Span: 4 ft Height: 4 ft Separation: N/a

Latitude: 36.787713 Longitude: -107.879066



NM-595 (Map # 20)



Type: Irregular Arch

Classification: Minor

Recorder: Edward Kotyk Date: 2014 Aug


Span: 4 ft
Height: 3 ft
Separation: N/a

Latitude: 36.813087 Longitude: -107.871374



Page 6 of 8

Thumbs-Up Hoodoo (Map # 1)




Recorder: Edward Kotyk
Date: 2014 Aug
Latitude: 36.8104
Longitude: -107.871

Comments: From the north looks like a

"Thumbs up"



The Twins Hoodoo (Map #2)



Recorder: Edward Kotyk
Date: 2014 Aug
Latitude: 36.8094
Longitude: -107.877


Comments: Two hoodoos abutting each

other.



Page 7 of 8

Hoodoo (Map #3)




Recorder: Edward Kotyk
Date: 2014 Aug
Latitude: 36.8118
Longitude: -107.879

Comments: Pectoglyph nearby.



Hoodoo (Map #4)



Recorder: Edward Kotyk
Date: 2014 Aug
Latitude: 36.812
Longitude: -107.879



Page 8 of 8

RANKING



Un-impressive in size or appearance. Not worth a hike.

Ordinary in size or appearance. Probably not worth the hike.

Standard in size and appearance. If in the area, maybe include it in the hike.

Exceptional either in size, appearance or photographically. Worth a hike.

Awesome in size, appearance, or photographically. A Must See!

ACCESSIBILITY



Can be seen from the road.

Easy Hike: Within 200 ft, relatively level ground.

Moderate Hike: Within 500 ft, may include slopes or hills.

Strenuous Hike: Within 1,000 ft, varied terrain may require minor climbing.

Very Strenuous Hike: Greater than 1,000 ft, steep slopes, climbing involved.

SITE ETIQUETTE

The arches are hundreds to thousands of years old. Some are very fragile and irreplaceable and your help is needed to preserve them for future generations to enjoy.

- Do not climb on the tops of arches.
- Pack out your trash.

TRAVEL ADVISORIES

- Maps and directions are for information only and are provided "as is" without warranty or any representation of accuracy, or timeliness of completeness.
- A 4-wheel drive, high clearance vehicle is highly recommended, with a full tank of gas.
- Pack a lunch and bring lots of water.
- Check the weather before heading out. Roads may become impassable when wet.
- Do not cross any washes that have water running in them. You may get stuck or swept away.
- The roads used to access the arch locations are oil & gas field roads. Be aware of large trucks and keep to the right of the road on hills and blind corners.
- Cell phone service is not available in some areas.
- Visit these arches at your own risk. The BLM, the City of Aztec Visitor Center and their employees are not responsible for injuries or damages to personal property.

REPORT VANDALISM

Report any vandalism to the Bureau of Land Management (BLM) hot line at 505-564-7600.