Page 1 of 15

NM-030 (Map #1)



Type: Classification: Recorder: Date: Span: Height: Separation: Latitude: Longitude: Pothole Arch Significant John Burns 1999 October 36 ft 10 ft N/a 36.7979 -107.726365



NM-031 (Map #2)



Type: Classification: Recorder: Date: Span: Height: Separation: Latitude: Longitude: Fin Arch Significant John Burns 1999 October 24 ft 11 ft N/a 36.801486 -107.726902



NM-040 (Map #3)



Type: Classification: Recorder:

Date: Span: Height: Separation: Latitude: Longitude: Alcove Arch Significant S Frederick / C Moore / J Remakel 2001 24 ft 7 ft N/a 36.800977 -107.726185



NM-060 (Map #4)



Type: Classification: Recorder: Date: Span: Height: Separation: Latitude: Longitude: Pothole Arch Minor Tom Van Bebber/Larry Beck 2008 April 8 ft 8 ft N/a 36.876629 -107.730292



Photos courtesy of Edward Kotyk, unless otherwise specified. (NM-###) is the arch numbering system used by Larry Beck, for the Natural Arch and Bridge Society (NABS). www.flickr.com/photos/archseeker/albums

Page 2 of 15

NM-61 (Map #5)



Type: Classification: Recorder: Date: Span: Height: Separation: Latitude: Longitude: Alcove Arch Significant Tom Van Bebber/Larry Beck 2008 April 15 ft 12 ft N/a 36.876534 -107.730722



NM-062 (Map #6)



Type: Classification: Recorder: Date: Span: Height: Separation: Latitude: Longitude: Pothole Arch Significant Tom Van Bebber/Larry Beck 2008 April 12 ft 10 ft N/a 36.876094 -107.731195



NM-063 (Map #7)



Type: Classification: Recorder: Date: Span: Height: Separation: Latitude: Longitude: Pothole Arch Significant Tom Van Bebber/Larry Beck 2008 April 13 ft 12 ft N/a 36.876471 -107.731297



NM-064 (Map #8)



Type: Classification: Recorder/Photo: Date: Span: Height: Separation: Latitude: Longitude: Propped Arch Minor Tom Van Bebber/Larry Beck 2008 April 1.5 ft 14 ft N/a 36.876331 -107.731333



Photos courtesy of Edward Kotyk, unless otherwise specified. (NM-###) is the arch numbering system used by Larry Beck, for the Natural Arch and Bridge Society (NABS). www.flickr.com/photos/archseeker/albums

Page 3 of 15

NM-065 (Map #9)



Type: Classification: Recorder/Photo: Date: Span: Height: Separation: Latitude: Longitude: Alcove Arch Minor Tom Van Bebber/Larry Beck 2008 April 12 ft 2 ft N/a 36.878 -107.732435



NM-075 (Map #10)



Type: Classification: Recorder/Photo: Date: Span: Height: Separation: Latitude: Longitude: Alcove Arch Minor NABS Group 2008 May 20 ft 4 ft N/a 36.879843 -107.724594



NM-116 Ventana Spring Arch (Map #11)



Type: Classification: Recorder: Date: Span: Height: Separation: Latitude: Longitude:

Pothole Arch Minor Larry Beck 2003 May 10 ft 4 ft N/a 36.789655 -107.757688



NM-117 (Map #12)



Type: Classification: Recorder: Date: Span: Height: Separation: Latitude: Longitude: Irregular Arch Minor Larry Beck 2003 May 3.5 ft 2.5 ft N/a 36.788972 -107.755916



Photos courtesy of Edward Kotyk, unless otherwise specified. (NM-###) is the arch numbering system used by Larry Beck, for the Natural Arch and Bridge Society (NABS). www.flickr.com/photos/archseeker/albums

Page 4 of 15

NM-118 (Map #13)



Type: Classification: Recorder: Date: Span: Height: Separation: Latitude: Longitude: Alcove Arch Significant Larry Beck 2003 May 18 ft 10 ft N/a 36.801933 -107.754918

NM-127 Two-Headed Snake Arch (Map #14)



Type: Classification: Recorder: Date: Span: Height: Separation: Latitude: Longitude: Fin Arch Minor Larry Beck 2007 September 16.5 ft 3 ft N/a 36.791327 -107.75066





NM-128 (Map #15)



Type: Classification: Recorder: Date: Span: Height: Separation: Latitude: Longitude: Pothole Arch Minor Larry Beck 2007 September 12.5 ft 4.5 ft N/a 36.793427 -107.74721



NM-129 (Map #16)



Type: Classification: Recorder: Date: Span: Height: Separation: Latitude: Longitude: Pothole Arch Significant Larry Beck 2007 September 28 ft 4 ft N/a 36.793715 -107.747553



Photos courtesy of Edward Kotyk, unless otherwise specified. (NM-###) is the arch numbering system used by Larry Beck, for the Natural Arch and Bridge Society (NABS). www.flickr.com/photos/archseeker/albums

Page 5 of 15

NM-144 (Map #17)



Type: Classification: Recorder: Date: Span: Height: Separation: Latitude: Longitude: Fin Arch Minor Larry Beck 2007 September 4 ft 1.5 ft N/a 36.797432 -107.748163



NM-145 Snail Arch (Map #18)



Type: Classification: Recorder: Date: Span: Height: Separation: Latitude: Longitude: Snail Arch Abandoned Arch Miniature Larry Beck 2007 September 2 ft 2 ft N/a 36.796064 -107.74348




NM-146 (Map #19)



Type: Classification: Recorder/Photo: Date: Span: Height: Separation: Latitude: Longitude: Pothole Arch Minor Larry Beck 2007 September 5 ft 2.5 ft N/a 36.798417 -107.747518



NM-147 (Map #20)



Type: Classification: Recorder: Date: Span: Height: Separation: Latitude: Longitude: Fin Arch Minor Larry Beck 2007 September 6 ft 2.5 ft N/a 36.805961 -107.750704



Photos courtesy of Edward Kotyk, unless otherwise specified. (NM-###) is the arch numbering system used by Larry Beck, for the Natural Arch and Bridge Society (NABS). www.flickr.com/photos/archseeker/albums

Page 6 of 15

NM-148 (Map #21)



Type: Classification: Recorder: Date: Span: Height: Separation: Latitude: Longitude: Pillar Arch Minor Larry Beck 2007 September 4 ft 4 ft N/a 36.805915 -107.750169




NM-149 (Map #22)



Type: Classification: Recorder: Date: Span: Height: Separation: Latitude: Longitude: Pothole Arch Minor Larry Beck 2007 September 6 ft 2 ft N/a 36.806849 -107.747844



NM-150 (Map #23)



Type: Classification: Recorder: Date: Span: Height: Separation: Latitude: Longitude: Fin Arch Minor Larry Beck 2007 September 5.5 ft 1 ft N/a 36.807894 -107.750456



NM-151 (Map #24)



Type: Classification: Recorder: Date: Span: Height: Separation: Latitude: Longitude: Fin Arch Minor Larry Beck 2007 September 6 ft 3 ft N/a 36.811539 -107.753466



Photos courtesy of Edward Kotyk, unless otherwise specified. (NM-###) is the arch numbering system used by Larry Beck, for the Natural Arch and Bridge Society (NABS). www.flickr.com/photos/archseeker/albums


Page 7 of 15

NM-152 (Map #25)



Type: Classification: Recorder: Date: Span: Height: Separation: Latitude: Longitude: Comments: Irregular Arch Miniature Larry Beck 2007 September 2.5 ft 1.5 ft N/a 36.800794 -107.745393 Upper arch has collapsed.





Type: Classification: Recorder: Date: Span: Height: Separation: Latitude: Longitude: Fin Arch Minor Larry Beck 2007 September 16.5 ft 4 ft N/a 36.800834 -107.745228



NM-154 Amigo Arch 2 (Map #27)



Type: Classification: Recorder: Date: Span: Height: Separation: Latitude: Longitude: Comments: Fin Arch Minor Larry Beck 2007 September 11 ft 3 ft N/a 36.800869 -107.745251 Arch in middle of photo behind tree.



NM-155 Amigo Arch 3 (Map #28)



Type: Classification: Recorder: Date: Span: Height: Separation: Latitude: Longitude: Comments: Pothole Arch Minor Larry Beck 2007 September 6.5 ft 2 ft N/a 36.800888 -107.745274 Arch in foreground of photo in front of tree.



Last Updated May 2020

Photos courtesy of Edward Kotyk, unless otherwise specified.

(NM-###) is the arch numbering system used by Larry Beck, for the Natural Arch and Bridge Society (NABS). <u>www.flickr.com/photos/archseeker/albums</u>

Page 8 of 15

NM-156 (Map #29)



Type: Classification: Recorder: Date: Span: Height: Separation: Latitude: Longitude: Pothole Arch Minor Larry Beck 2007 September 7 ft 4 ft N/a 36.790619 -107.747829



NM-157 (Map #30)



Type: Classification: Recorder: Date: Span: Height: Separation: Latitude: Longitude: Pillar Arch Minor Larry Beck 2007 September 4 ft 8 ft N/a 36.790881 -107.746859





NM-158 Rhino Arch (Map #31)

Type: Classification: Recorder: Date: Span: Height: Separation: Latitude: Longitude: Pillar Arch Minor Larry Beck 2007 September 7.5 ft 4 ft N/a 36.802046 -107.743972

NM-159 (Map #32)



Type: Classification: Recorder: Date: Span: Height: Separation: Latitude: Longitude: Pothole Arch Significant Larry Beck 2007 September 14 ft 15 ft N/a 36.802322 -107.745025



Photos courtesy of Edward Kotyk, unless otherwise specified. (NM-###) is the arch numbering system used by Larry Beck, for the Natural Arch and Bridge Society (NABS). www.flickr.com/photos/archseeker/albums

Page 9 of 15

NM-160 (Map #33)



Type: Classification: Recorder: Date: Span: Height: Separation: Latitude: Longitude:

Type:

Date: Span:

Height:

Latitude:

Longitude:

Separation:

Classification:

Recorder/Photo:

Pothole Arch Minor Larry Beck 2007 September 12 ft 3 ft N/a 36.80238 -107.747677

Pothole Arch

Larry Beck 2007 September

36.803417 -107.741253

Minor

10 ft

2.5 ft


N/a



NM-161 (Map #34)



NM-241 (Map #35)



Type: Classification: Recorder: Date: Span: Height: Separation: Latitude: Longitude: Irregular Arch Minor Peter Jamieson/Gwenda Ferris 2010 June 6 ft 4 ft N/a 36.817696 -107.727198





NM-242 (Map #36)



Type: Classification: Recorder: Date: Span: Height: Separation: Latitude: Longitude: Fin Arch Minor Peter Jamieson/Gwenda Ferris 2010 July 9 ft 3 ft N/a 36.816903 -107.727522



Photos courtesy of Edward Kotyk, unless otherwise specified. (NM-###) is the arch numbering system used by Larry Beck, for the Natural Arch and Bridge Society (NABS). www.flickr.com/photos/archseeker/albums

Page 10 of 15

NM-277 (Map #37)



Type: Classification: Recorder: Date: Span: Height: Separation: Latitude: Longitude: Pothole Arch Significant Larry Beck 2011 August 21 ft 6 ft N/a 36.842518 -107.736825

NM-632 Boulder In Me Arch (Map #38)



Type: Classification: Recorder: Date: Span: Height: Separation: Latitude: Longitude: Abandoned Arch Minor Edward Kotyk 2011 September 16 ft 5 ft N/a 36.78891 -107.755182





NM-633 (Map #39)



Type: Classification: Recorder: Date: Span: Height: Separation: Latitude: Longitude: Pothole Arch Minor Edward Kotyk 2011 September 4.5 ft 3 ft N/a 36.7884 -107.755537



NM-634 Pinyon Arch (Map #40)



Type: Classification: Recorder: Date: Span: Height: Separation: Latitude: Longitude: Pothole Arch Minor Edward Kotyk 2011 September 5 ft 6 ft N/a 36.809028 -107.746669



Photos courtesy of Edward Kotyk, unless otherwise specified. (NM-###) is the arch numbering system used by Larry Beck, for the Natural Arch and Bridge Society (NABS). www.flickr.com/photos/archseeker/albums

Page 11 of 15

NM-635 (Map #41)



Type: Classification: Recorder: Date: Span: Height: Separation: Latitude: Longitude: Pillar Arch Miniature Edward Kotyk 2011 September 2.5 ft 1.5 ft N/a 36.800809 -107.745326



NM-636 (Map #42)



Type: Classification: Recorder: Date: Span: Height: Separation: Latitude: Longitude: Irregular Arch Miniature Edward Kotyk 2011 September 1.5 ft 2 ft N/a 36.798027 -107.748467



NM-637 (Map #43)



Type: Classification: Recorder: Date: Span: Height: Separation: Latitude: Longitude: Pothole Arch Minor Edward Kotyk 2013 March 5 ft 3 ft N/a 36.815224 -107.728448



NM-638 (Map #44)



Type: Classification: Recorder: Date: Span: Height: Separation: Latitude: Longitude: Pothole Arch Miniature Edward Kotyk 2013 March 2 ft 2 ft N/a 36.814893 -107.729028



Photos courtesy of Edward Kotyk, unless otherwise specified. (NM-###) is the arch numbering system used by Larry Beck, for the Natural Arch and Bridge Society (NABS). <u>www.flickr.com/photos/archseeker/albums</u>

Page 12 of 15

NM-639 (Map #45)



Type: Classification: Recorder: Date: Span: Height: Separation: Latitude: Longitude: Abandoned Arch Miniature Edward Kotyk 2013 March 2 ft 2 ft N/a 36.815001 -107.728109



NM-640 (Map #46)



Type: Classification: Recorder: Date: Span: Height: Separation: Latitude: Longitude: Pothole Arch Minor Edward Kotyk 2013 March 4 ft 4 ft N/a 36.814392 -107.728971



NM-641 (Map #47)



Type: Classification: Recorder: Date: Span: Height: Separation: Latitude: Longitude: Butress Arch Minor Edward Kotyk 2013 March 3 ft 6 ft N/a 36.869448 -107.732759



NM-642 (Map #48)



Type: Classification: Recorder: Date: Span: Height: Separation: Latitude: Longitude: Pothole Arch Minor Edward Kotyk 2013 April 5 ft 1 ft N/a 36.797153 -107.747849



Photos courtesy of Edward Kotyk, unless otherwise specified. (NM-###) is the arch numbering system used by Larry Beck, for the Natural Arch and Bridge Society (NABS). www.flickr.com/photos/archseeker/albums

Page 13 of 15

NM-643 Exclamation Point Arch (Map #49)



Type: Classification: Recorder: Date: Span: Height: Separation: Latitude: Longitude: Fin Arch Miniature Edward Kotyk 2013 April 3 ft 0.8 ft N/a 36.79728 -107.749363



NM-644 (Map #50)



Type: Classification: Recorder: Date: Span: Height: Separation: Latitude: Longitude: Pothole Arch Minor Edward Kotyk 2013 April 5 ft 0.8 ft N/a 36.797606 -107.748561



NM-645 (Map #51)



Type: Classification: Recorder: Date: Span: Height: Separation: Latitude: Longitude: Pothole Arch Miniature Edward Kotyk 2013 April 2 ft 2 ft N/a 36.798114 -107.743802



NM-646 (Map #52)



Type: Classification: Recorder: Date: Span: Height: Separation: Latitude: Longitude: Alcove Arch Minor Edward Kotyk 2013 April 5 ft 1.3 ft N/a 36.798414 -107.747535



Photos courtesy of Edward Kotyk, unless otherwise specified. (NM-###) is the arch numbering system used by Larry Beck, for the Natural Arch and Bridge Society (NABS). www.flickr.com/photos/archseeker/albums

Page 14 of 15

NM-726 (Map #53)



Type: Classification: Recorder: Date: Span: Height: Separation: Latitude: Longitude: Pothole Arch Significant Kenny Bingham 2020 April 22 ft 14 ft N/a 36.793584 -107.740188



Photo by Cathy Cumberworth

AZTEC REGION PUMP CANYON Page 15 of 15

RANKING



Un-impressive in size or appearance. Not worth a hike. Ordinary in size or appearance. Probably not worth the hike. Standard in size and appearance. If in the area, maybe include it in the hike. Exceptional either in size, appearance or photographically. Worth a hike. Awesome in size, appearance, or photographically. A Must See!

ACCESSIBILITY



Can be seen from the road.

Easy Hike: Within 200 ft, relatively level ground.

Moderate Hike: Within 500 ft, may include slopes or hills.

Strenuous Hike: Within 1,000 ft, varied terrain may require minor climbing.

Very Strenuous Hike: Greater than 1,000 ft, steep slopes, climbing involved.

SITE ETIQUETTE

The arches are hundreds to thousands of years old. Some are very fragile and irreplaceable and your help is needed to preserve them for future generations to enjoy.

- Do not climb on the tops of arches.
- Pack out your trash.

TRAVEL ADVISORIES

- Maps and directions are for information only and are provided "as is" without warranty or any representation of accuracy, or timeliness of completeness.
- A 4-wheel drive, high clearance vehicle is highly recommended, with a full tank of gas.
- Pack a lunch and bring lots of water.
- Check the weather before heading out. Roads may become impassable when wet.
- Do not cross any washes that have water running in them. You may get stuck or swept away.
- The roads used to access the arch locations are oil & gas field roads. Be aware of large trucks and keep to the right of the road on hills and blind corners.
- Cell phone service is not available in some areas.
- Visit these arches at your own risk. The BLM, the City of Aztec Visitor Center and their employees are not responsible for injuries or damages to personal property.

REPORT VANDALISM

• Report any vandalism to the Bureau of Land Management (BLM) hot line at 505-564-7600.

Photos courtesy of Edward Kotyk, unless otherwise specified. (NM-###) is the arch numbering system used by Larry Beck, for the Natural Arch and Bridge Society (NABS). www.flickr.com/photos/archseeker/albums