Page 1 of 7

NM-110 (Map #1)



Type: Pillar Arch
Classification: Minor
Recorder: Larry Beck
Date: 2003 May
Span: 9 ft

Span: 9 ft
Height: 3 ft
Separation: N/a

Latitude: 36.786792 Longitude: -107.855884



NM-111 (Map #2)



Type: Pothole Arch
Classification: Minor
Recorder: Larry Beck
Date: 2003 May
Span: 5 ft

Height: 6 ft
Separation: N/a

Latitude: 36.784959 Longitude: -107.853967



NM-112 Serendipity Twin Bridge (Map #3)



Type: Irregular Arch
Classification: Significant
Recorder: Larry Beck
Date: 2003 May
Span: 19 ft
Height: 8 ft
Separation: N/a

Latitude: 36.782062 Longitude: -107.853793



NM-224 (Map #4)



Type: Fin Arch
Classification: Minor
Recorder: Larry Beck
Date: 2009 August


Span: 10 ft Height: 4 ft Separation: N/a

Latitude: 36.768912 Longitude: -107.850829



Page 2 of 7

NM-225 Crab Arch (Map #5)



Type: Abandoned Arch
Classification: Minor
Recorder: Larry Beck
Date: 2009 August

Span: 8 ft Height: 2 ft Separation: N/a

Latitude: 36.771591 Longitude: -107.852411



NM-226 (Map #6)



Type: Pillar Arch
Classification: Minor
Recorder: Larry Beck
Date: 2009 August
Span: 5.5 ft

Height: 2.5 ft
Separation: N/a

Latitude: 36.771804 Longitude: -107.857347



NM-227 (Map #7)



Type: Fin Arch
Classification: Minor
Recorder: Larry Beck
Date: 2009 August

Span: 11 ft Height: 4 ft Separation: N/a

Latitude: 36.778617 Longitude: -107.858365



NM-228 (Map #8)



Type: Pothole Arch Classification: Minor

Recorder: Larry Beck Date: 2009 August

Span: 4.5 ft Height: 6 ft Separation: N/a

Latitude: 36.780441 Longitude: -107.859106



Page 3 of 7

NM-254 Slane Canyon Arch (Map #9)



Type: Alcove Arch
Classification: Significant
Recorder: Larry Beck
Date: 2010 August

Span: 23 ft
Height: 6 ft
Separation: N/a

Latitude: 36.810419 Longitude: -107.84549



NM-305 (Map #10)



Type: Fin Arch
Classification: Minor
Recorder: Edward Kotyk

Date: Edward Kotyk

2011 August

Span: 6.5 ft Height: 3 ft Separation: N/a

Latitude: 36.810631 Longitude: -107.847682



NM-362 (Map #11)



Type: Pothole Arch Classification: Minor


Recorder: Edward Kotyk Date: 2011 August

Span: 11 ft
Height: 3 ft
Separation: N/a

Latitude: 36.806137 Longitude: -107.844445



NM-363 (Map #12)



Type: Alcove Arch
Classification: Significant
Recorder: Edward Kotyk
Date: 2011 August

Span: 37 ft Height: 14 ft Separation: 2 ft

Latitude: 36.810997 Longitude: -107.845134



Page 4 of 7

NM-364 (Map #13)



Type: Pothole Arch Classification: Minor

Recorder: Edward Kotyk Date: 2011 August

Span: 12 ft Height: 12 ft Separation: 1 ft

Latitude: 36.811747 Longitude: -107.846372



NM-365 (Map #14)



Type: Pothole Arch Classification: Minor

Recorder: Edward Kotyk Date: 2011 August

Span: 6.5 ft Height: 2.25 ft Separation: N/a

Latitude: 36.814132 Longitude: -107.850996



NM-663 (Map #15)



Type: Fin Arch Classification: Minor

Recorder: Edward Kotyk
Date: 2011 August

Span: 4 ft
Height: 1 ft
Separation: N/a

Latitude: 36.821478 Longitude: -107.854687



NM-664 (Map #16)



Type: Alcove Arch
Classification: Miniature
Recorder: Edward Kotyk
Date: 2011 August

Span: 2.5 ft Height: 2 ft Separation: N/a

Latitude: 36.821628 Longitude: -107.85461



Page 5 of 7

NM-659 (Map #17)




Type: Pillar Arch Classification: Miniature Recorder: Edward Kotyk Date: 2011 August

Span: 2.5 ft Height: 2.5 ft Separation: N/a

Latitude: 36.809831 Longitude: -107.845187



NM-660 (Map #18)



Type: Pillar Arch Classification: Minor Recorder: Edward Kotyk


Date: 2011 August Span: 6 ft Height: 4.5 ft

Separation: Latitude: 36.811202 Longitude: -107.845082

N/a



NM-661 (Map #19)



Type: Pillar Arch Classification: Miniature Recorder: Edward Kotyk 2011 August Date:

2.5 ft Span: Height: 3 ft Separation: N/a Latitude:

36.811618 Longitude: -107.8449



NM-662 (Map #20)



Type: Pothole Arch

Classification: Minor

Recorder: Edward Kotyk Date: 2011 August

4 ft Span: Height: 1 ft Separation: N/a

Latitude: 36.812582 -107.847452 Longitude:



Page 6 of 7

NM-658 The Anvil Arch (Map #21)




Abandoned Arch Type: Classification: Miniature Recorder: Edward Kotyk 2011 June Date: Span: 2 ft Height: 2 ft Separation: N/a

Latitude: 36.785085 Longitude: -107.864302



NM-656 (Map #22)



Alcove Arch Type: Classification: Minor Recorder: Edward Kotyk Date: 2011 June 3 ft (est.) Span: Height: 2 ft (est.) Separation: N/a Latitude: 36.771743

Longitude: -107.857276



NM-657 Medusa's Window (Map #23)



Pothole Arch Type: Classification: Miniature Recorder: Edward Kotyk 2011 June Date: Span: 1.5 ft Height: 1.5 ft Separation: N/a Latitude: 36.771679

-107.857119



Longitude:

Page 7 of 7

RANKING



Un-impressive in size or appearance. Not worth a hike.

Ordinary in size or appearance. Probably not worth the hike.

Standard in size and appearance. If in the area, maybe include it in the hike.

Exceptional either in size, appearance or photographically. Worth a hike.

Awesome in size, appearance, or photographically. A Must See!

ACCESSIBILITY



Can be seen from the road.

Easy Hike: Within 200 ft, relatively level ground.

Moderate Hike: Within 500 ft, may include slopes or hills.

Strenuous Hike: Within 1,000 ft, varied terrain may require minor climbing.

Very Strenuous Hike: Greater than 1,000 ft, steep slopes, climbing involved.

SITE ETIQUETTE

The arches are hundreds to thousands of years old. Some are very fragile and irreplaceable and your help is needed to preserve them for future generations to enjoy.

- Do not climb on the tops of arches.
- Pack out your trash.

TRAVEL ADVISORIES

- Maps and directions are for information only and are provided "as is" without warranty or any representation of accuracy, or timeliness of completeness.
- A 4-wheel drive, high clearance vehicle is highly recommended, with a full tank of gas.
- Pack a lunch and bring lots of water.
- Check the weather before heading out. Roads may become impassable when wet.
- Do not cross any washes that have water running in them. You may get stuck or swept away.
- The roads used to access the arch locations are oil & gas field roads. Be aware of large trucks and keep to the right of the road on hills and blind corners.
- Cell phone service is not available in some areas.
- Visit these arches at your own risk. The BLM, the City of Aztec Visitor Center and their employees are not responsible for injuries or damages to personal property.

REPORT VANDALISM

Report any vandalism to the Bureau of Land Management (BLM) hot line at 505-564-7600.