Page 1 of 9

NM-212 The Court Jester (Map #1)



Type: Buttress Arch
Classification: Minor
Recorder: Larry Beck
Date: 2009 July
Span: 6 ft

Span: 6 ft Height: 15 ft Separation: N/a

Latitude: 36.785897 Longitude: -107.832439



#### NM-213 The Doorway (Map #2)



Type: Fin Arch
Classification: Minor
Recorder: Larry Beck
Date: 2009 July
Span: 3 ft

Span: 3 ft Height: 6 ft Separation: N/a

Latitude: 36.776518 Longitude: -107.839139

Comments: Two smaller openings on each side of doorway.



#### NM-214 (Map #3)



Type: Fin Arch
Classification: Minor
Recorder: Larry Beck
Date: 2009 July
Span: 3 ft

Span: 3 ft Height: 7 ft Separation: N/a

Latitude: 36.775397 Longitude: -107.850208



#### NM-215 (Map #4)



Type: Fin Arch
Classification: Minor
Recorder: Larry Beck
Date: 2009 July
Span: 14 ft

Span: 14 ft Height: 3.5 ft Separation: N/a

Latitude: 36.776078 Longitude: -107.846653

Comments: Small window also located

above this arch.



Page 2 of 9

## NM-216 Skull Arch (Map #5)



Type: Pillar Arch
Classification: Minor
Recorder: Larry Beck
Date: 2009 July
Span: 6 ft

Height: 3 ft
Separation: N/a
Latitude: 36.77564
Longitude: -107.84592



## **NM-527** (Map #6)



Type: Fin Arch
Classification: Minor
Recorder/Photo: Larry Beck
Date: 2016 June

Span: 4 ft
Height: 2 ft
Separation: N/a

Latitude: 36.775516 Longitude: -107.823254



#### NM-528 (Map #7)



Type: Pothole Arch Classification: Minor

Recorder/Photo: Larry Beck Date: 2016 June

Span: 4 ft
Height: 5 ft
Separation: N/a
Latitude: 36.7738
Longitude: -107.823504



#### NM-530 (Map #8)



Type: Pothole Arch

Classification: Minor
Recorder/Photo: Larry Beck
Date: 2016 July
Span: 14 ft
Height: 3 ft
Separation: N/a

Latitude: 36.780616 Longitude: -107.842249



Page 3 of 9

## **NM-531** (Map #9)



Type: Pothole Arch
Classification: Minor
Recorder/Photo: Larry Beck
Date: 2016 August

Span: 10 ft Height: 15 ft Separation: N/a

Latitude: 36.783407 Longitude: -107.82957



## **NM-555 Moai Arch** (Map #10)



Type: Abandoned Arch
Classification: Miniature
Recorder: Edward Kotyk
Date: 2011 September


Span: 3 ft Height: 2.5 ft Separation: N/a

Latitude: 36.776815 Longitude: -107.847727

Comments: Outcrop has two arches.



## NM-665 (Map #11)



Type: Pillar Arch Classification: Minor

Recorder: Edward Kotyk
Date: 2011 May
Span: Not Recorded
Height: Not Recorded

Separation: N/a

Latitude: 36.776759 Longitude: -107.840119



Page 4 of 9

**NM-564** (Map #12)



Type: Pillar Arch Classification: Minor

Recorder: Edward Kotyk Date: 2011 May

Span: 2 ft Height: 3 ft Separation: N/a

Latitude: 36.775897 Longitude: -107.839963



**NM-666** (Map #13)



Type: Buttress Arch
Classification: Minor
Recorder: Edward Kotyk
Date: 2011 May
Span: Not Recorded

Not Recorded

Height: Not Separation: N/a

Latitude: 36.77899 Longitude: -107.841868



NM-669 (Map #14)



Type: Pothole Arch Classification: Minor

Recorder: Edward Kotyk
Date: 2011 September

Span: 10 ft Height: 8 ft Separation: 1.5

Latitude: 36.776456 Longitude: -107.846938



**NM-670** (Map #15)



Type: Abandoned Arch

Classification: Miniature
Recorder: Edward Kotyk
Date: 2011 September

Span: 2 ft Height: 1 ft Separation: N/a

Latitude: 36.777017 Longitude: -107.849427



Page 5 of 9

## **NM-671** (Map #16)



Type: Pothole Arch Classification: Minor


Recorder: Edward Kotyk
Date: 2011 September

Span: 10 ft Height: 6 ft Separation: 1.5

Latitude: 36.776612 Longitude: -107.849403



## NM-672 (Map #17)



Type: Abandoned Arch
Classification: Miniature
Recorder: Edward Kotyk
Date: 2011 September

Span: 2 ft
Height: 2 ft
Separation: N/a

Latitude: 36.776705 Longitude: -107.849713



#### **NM-563** (Map #18)



Type: Pothole Arch
Classification: Miniature
Recorder: Edward Kotyk
Date: 2011 September

Span: 2.5 ft
Height: 2 ft
Separation: N/a

Latitude: 36.776064 Longitude: -107.849659



## **NM-673** (Map #19)



Type: Pothole Arch
Classification: Miniature
Recorder: Edward Kotyk
Date: 2011 September

Span: 3 ft
Height: 3.5 ft
Separation: N/a

Latitude: 36.776024 Longitude: -107.849978



Page 6 of 9

## **NM-562 Foo Dog Arch** (Map #20)



Type: Abandoned Arch
Classification: Miniature
Recorder: Edward Kotyk
Date: 2011 September

Span: 1 ft Height: 2 ft Separation: N/a

Latitude: 36.776179 Longitude: -107.849913



## NM-667 Gopher Arch (Map #21)



Type: Abandoned Arch
Classification: Miniature
Recorder: Edward Kotyk
Date: 2011 May

Span: 1 ft Height: 1 ft Separation: N/a

Latitude: 36.775183 Longitude: -107.845411



## NM-668 Turtle and Toad Arches (Map #22)



Type: Irregular Arch
Classification: Miniature
Recorder: Edward Kotyk
Date: 2011 May
Span: 1 ft

Height: 1 ft
Separation: N/a
Latitude: 36.7

Latitude: 36.769946 Longitude: -107.849577 Comments: From top of r

From top of mesa, toad on left and turtle on the right in photo. Turtle more visible from canyon floor.



Page 7 of 9

## **NM-556** (Map #23)



Type: Abandoned Arch

Classification: Minor

Recorder: NABS (4 Corners Chapter)

Date: 2017 Oct

Span: 3 Height: 3 Separation: N/a

Latitude: 36.776609 Longitude: -107.848363



#### **NM-559** (Map #24)



Type: Alcove Arch Classification: Significant

Recorder: NABS (4 Corners Chapter)


Date: 2017 Oct

Span: 10 Height: 16 Separation: N/a

Latitude: 36.778056 Longitude: -107.839628



#### **NM-561** (Map #25)



Type: Pothole Arch Classification: Significant

Recorder: NABS (4 Corners Chapter)

Date: 2017 Oct

Span: 12 Height: 12 Separation: N/a

Latitude: 36.778166 Longitude: -107.839901



## **NM-560** (Map #26)



Type: Pothole Arch Classification: Significant

Recorder: NABS (4 Corners Chapter)

Date: 2017 Oct

Span: 12
Height: 10
Separation: N/a

Latitude: 36.778257 Longitude: -107.839978



Page 8 of 9

## NM-557 Vaca Canyon Double Arch (Map #27)



Type: Alcove Arch Classification: Significant

Recorder: NABS (4 Corners Chapter)

Date: 2017 Oct

Span: 25 Height: 15 Separation: N/a

Latitude: 36.778469 Longitude: -107.840012



## NM-558 (Map #28)



Type: Pothole Arch

Classification: Minor

Recorder: NABS (4 Corners Chapter)

Date: 2017 Oct

Span: 13 Height: 3.5 Separation: N/a

Latitude: 36.778622 Longitude: -107.840113



Page 9 of 9

#### **RANKING**



Un-impressive in size or appearance. Not worth a hike.

Ordinary in size or appearance. Probably not worth the hike.

Standard in size and appearance. If in the area, maybe include it in the hike.

Exceptional either in size, appearance or photographically. Worth a hike.

Awesome in size, appearance, or photographically. A Must See!

#### ACCESSIBILITY



Can be seen from the road.

Easy Hike: Within 200 ft, relatively level ground.



Moderate Hike: Within 500 ft, may include slopes or hills.

Strenuous Hike: Within 1,000 ft, varied terrain may require minor climbing.

Very Strenuous Hike: Greater than 1,000 ft, steep slopes, climbing involved.

#### SITE ETIQUETTE

The arches are hundreds to thousands of years old. Some are very fragile and irreplaceable and your help is needed to preserve them for future generations to enjoy.

- Do not climb on the tops of arches.
- Pack out your trash.

#### TRAVEL ADVISORIES

- Maps and directions are for information only and are provided "as is" without warranty or any representation of accuracy, or timeliness of completeness.
- A 4-wheel drive, high clearance vehicle is highly recommended, with a full tank of gas.
- Pack a lunch and bring lots of water.
- Check the weather before heading out. Roads may become impassable when wet.
- Do not cross any washes that have water running in them. You may get stuck or swept away.
- The roads used to access the arch locations are oil & gas field roads. Be aware of large trucks and keep to the right of the road on hills and blind corners.
- Cell phone service is not available in some areas.
- Visit these arches at your own risk. The BLM, the City of Aztec Visitor Center and their employees are not responsible for injuries or damages to personal property.

#### REPORT VANDALISM

Report any vandalism to the Bureau of Land Management (BLM) hot line at 505-564-7600.