Page 1 of 14

North Area

NM-257



Type: Pothole Arch

Classification: Minor Recorder/Photo: Larry Beck

Date: 2010 September

Span: 8 ft
Height: 4 ft
Separation: N/a

County: San Juan Latitude: 36.656801 Longitude: -107.7618

NM-258



Type: Abandoned Arch

Classification: Minor

Recorder/Photo: Larry Beck

Date: 2010 September

Span: 4 ft Height: 5 ft Separation: N/a

County: San Juan Latitude: 36.661219 Longitude: -107.759023

NM-259



Type: Irregular Arch

Classification: Minor

Recorder/Photo: Larry Beck

Date: 2010 September

Span: 2 ft Height: 4 ft

Separation: N/a

County: San Juan Latitude: 36.664338

Longitude: -107.773074

Page 2 of 14

NM-260



Type: Pothole Arch

Classification: Minor

Recorder/Photo: Peter Jamieson/Gwenda Ferris

Date: 2010 September

Span: 3.5 ft Height: 3 ft Separation: N/a

County: San Juan Latitude: 36.678204 Longitude: -107.754263

NM-261



Type: Alcove Arch Classification: Significant


Recorder/Photo: Peter Jamieson/Gwenda Ferris

Date: 2010 September

Span: 20 ft
Height: 23 ft
Separation: N/a
County: San Juan

Latitude: 36.655195 Longitude: -107.775847

NM-262



Type: Fin Arch Classification: Minor

Recorder/Photo: Peter Jamieson/Gwenda Ferris

Date: 2010 September

Span: 3 ft
Height: 4 ft
Separation: N/a

County: San Juan Latitude: 36.649939 Longitude: -107.77192

NM-263



Type: Fin Arch Classification: Minor

Recorder/Photo: Peter Jamieson/Gwenda Ferris

Date: 2010 September

Span: 5 ft
Height: 1.5 ft
Separation: N/a

County: San Juan Latitude: 36.651923 Longitude: -107.77295

Page 3 of 14

NM-264




Fin Arch Type: Classification: Minor

Recorder/Photo: Terry Sorenson 2010 October Date:

Span: 6 ft Height: 5 ft Separation: N/a

County: San Juan Latitude: 36.650494 Longitude: -107.752667

NM-278



Type: Pothole Arch

Classification: Minor

Recorder/Photo: Larry Beck 2011 September

Date:

Span: 4 ft Height: 8 ft Separation: N/a

County: San Juan 36.670009 Latitude: -107.703364 Longitude:

NM-368



Type: Pothole Arch

Classification: Minor Recorder/Photo: Larry Beck Date: 2013 June

10 ft Span: 7 ft Height: Separation: N/a

County: San Juan Latitude: 36.646628 Longitude: -107.691475

NM-430



Fin Arch Type: Classification: Minor Recorder/Photo: Larry Beck 2014 August Date:

Span: 4 ft Height: 3 ft Separation: N/a

County: San Juan Latitude: 36.665063 Longitude: -107.754369

Page 4 of 14

NM-431 Ojos de Largo



Type: Buttress Arch Classification: Minor

Recorder/Photo: Larry Beck Date: 2014 August

Span: 8 ft Height: 5 ft Separation: N/a

County: San Juan Latitude: 36.633521 Longitude: -107.71752

NM-432



Type: Alcove Arch
Classification: Significant
Recorder/Photo: Larry Beck
Date: 2014 August

Span: 35 ft Height: 8 ft Separation: N/a

County: San Juan Latitude: 36.631686 Longitude: -107.709788

NM-433



Type: Pothole Arch

Classification: Minor Recorder/Photo: Larry E

Recorder/Photo: Larry Beck Date: 2014 August

Span: 8 ft Height: 3 ft Separation: N/a

County: San Juan
Latitude: 36.659231
Longitude: -107.758015

NM-434



Type: Pothole Arch

Classification: Minor

Recorder/Photo: Larry Beck Date: 2014 August

Span: 10 ft Height: 5 ft Separation: N/a

County: San Juan
Latitude: 36.651385
Longitude: -107.758899

Page 5 of 14

NM-435



Type: Pothole Arch


Classification: Minor Recorder/Photo: Larry Beck

Date: 2014 September

Span: 4 ft Height: 2 ft Separation: N/a

County: San Juan Latitude: 36.698642 Longitude: -107.735713

NM-436



Type: Pothole Arch

Classification: Minor

Recorder/Photo: Larry Beck

Date: 2014 September

Span: 4 ft Height: 3 ft Separation: N/a

County: San Juan Latitude: 36.695659 Longitude: -107.729553

NM-437



Type: Pothole Arch
Classification: Significant
Recorder/Photo: Larry Beck
Date: 2014 September

Span: 12 ft
Height: 12 ft
Separation: N/a

County: San Juan Latitude: 36.696196 Longitude: -107.727887

NM-438



Type: Pillar Arch
Classification: Minor
Recorder/Photo: Larry Beck

Date: 2014 September

Span: 2 ft Height: 6 ft Separation: N/a

County: San Juan Latitude: 36.694918 Longitude: -107.726825

Page 6 of 14

NM-439



Type: Pothole Arch Classification: Minor Recorder/Photo: Larry Beck

Date: 2014 September

Span: 10 ft

Height: Not Recorded

Separation: 2 ft

County: San Juan
Latitude: 36.695344
Longitude: -107.724568

NM-440



Type: Alcove Arch Classification: Minor Recorder/Photo: Larry Beck

Date: 2014 September Span: 20

Height: Not Recorded

Separation: N/a

County: San Juan Latitude: 36.693624 Longitude: -107.721563

NM-448



Type: Alcove Arch
Classification: Significant
Recorder/Photo: Larry Beck
Date: 2014 October

Span: 10 ft
Height: 12 ft
Separation: 2 ft
County: San Juan


Latitude: 36.684709 Longitude: -107.726841

Comments: Located on NM State Trust Lands.

Page 7 of 14

Central Area

NM-019



Type: Abandoned Arch

Classification: Minor

Recorder/Photo: Nicholus Terzakis Date: 1996 September

Span: 6 ft
Height: 5 ft
Separation: N/a

County: San Juan Latitude: 36.592138 Longitude: -107.677281

NM-020



Type: Fin Arch Classification: Minor

Recorder/Photo: Nicholus Terzakis Date: 1996 Septemebr

Span: 4 ft Height: 6 ft Separation: N/a

County: San Juan Latitude: 36.581373 Longitude: -107.676678

NM-100 Enchanted Arch



Type: Alcove Arch
Classification: Significant
Recorder/Photo: Larry Beck
Date: 2013 June
Span: 25 ft
Height: 15 ft

Separation: N/a
County: San Juan
Latitude: 36.603871
Longitude: -107.656286

Comments: Located on NM State Trust Lands.


Page 8 of 14

NM-197



Alcove Arch Type: Classification: Minor Recorder/Photo: Larry Beck 2009 June Date: 12 ft Span: Height: 4 ft Separation: 5 ft County: San Juan Latitude: 36.577241 -107.6782 Longitude:

NM-321



Type: Pothole Arch Classification: Minor Recorder/Photo: Larry Beck 2012 July Date: Span: 4 ft Height: 5 ft Separation: N/a County: San Juan Latitude: 36.596673

NM-322



Type: Abandoned Arch

-107.678219


-107.677675

Classification: Minor Recorder/Photo: Larry Beck Date: 2012 July Span: 6 ft 5 ft Height: Separation: N/a County: San Juan Latitude: 36.595966

Longitude:

Longitude:

NM-323



Alcove Arch Type: Classification: Minor Recorder/Photo: Larry Beck 2012 July Date: Span: 12 ft Height: 3 ft Separation: N/a San Juan County: Latitude: 36.59166 -107.679764 Longitude:

(NM-###) is the arch numbering system used by Larry Beck, for the Natural Arch and Bridge Society (NABS). www.flickr.com/photos/archseeker/albums

Page 9 of 14

NM-324



Pothole Arch Type: Classification: Minor Recorder/Photo: Larry Beck 2012 July Date: Span: 8 ft Height: 10 ft Separation: N/a County: San Juan Latitude: 36.591666 Longitude: -107.681222

NM-325



Type: **Buttress Arch** Classification: Minor Recorder/Photo: Larry Beck 2012 July Date: Span: 9 ft 7 ft Height: Separation: N/a County: San Juan Latitude: 36.591004 Longitude: -107.685864

NM-326



Type: Fin Arch Classification: Minor Recorder/Photo: Larry Beck 2012 July Date: 10 ft Span: Height: 7 ft Separation: N/a County: San Juan Latitude: 36.589721 Longitude: -107.685669

NM-367



Type: Fin Arch
Classification: Minor
Recorder/Photo: Larry Beck
Date: 2013 June

Span: 5 ft Height: 3 ft Separation: N/a

County: San Juan Latitude: 36.615345 Longitude: -107.669311

Page 10 of 14

Longitude:

NM-369



Pothole Arch Type: Classification: Minor Recorder/Photo: Larry Beck 2013 June Date: 10 ft Span: Height: 6 ft Separation: N/a County: San Juan Latitude: 36.609547

-107.663748

NM-370 Arco Bonito



Type: Fin Arch Classification: Significant Recorder/Photo: Larry Beck 2013 June Date: Span: 15 ft Height: 8 ft Separation: N/a County: San Juan Latitude: 36.609691 Longitude: -107.662653

NM-371 Goldfish Arch



Type: Fin Arch
Classification: Miniature
Recorder/Photo: Larry Beck
Date: 2013 June
Span: 2 ft
Height: 1 ft
Separation: N/a

County: San Juan
Latitude: 36.610604
Longitude: -107.65911

NM-372



Type: Buttress Arch

Classification: Minor
Recorder/Photo: Larry Beck
Date: 2013 June

Span: 2 ft
Height: 4 ft
Separation: N/a
County: San

County: San Juan Latitude: 36.605646 Longitude: -107.651096

Comments: Located on NM State Trust Lands.

Page 11 of 14

NM-373 Solstice Arch



Type: Fin Arch
Classification: Significant
Recorder/Photo: Larry Beck
Date: 2013 June
Span: 47 ft
Height: 4 ft
Separation: N/a
County: San Juan

County: San Juan Latitude: 36.597152 Longitude: -107.655813

Comments: Located on NM State Trust Lands.

NM-374



Type: Buttress Arch
Classification: Miniature
Recorder/Photo: Larry Beck
Date: 2013 June

Span: 3 ft
Height: 3 ft
Separation: N/a
County: San

County: San Juan Latitude: 36.597542 Longitude: -107.656863

Comments: Located on NM State Trust Lands.

NM-375



Type: Abandoned Arch

Classification: Minor
Recorder/Photo: Larry Beck
Date: 2013 June

Span: 5 ft
Height: 3 ft
Separation: N/a
County: San

County: San Juan Latitude: 36.598948 Longitude: -107.66355

NM-376



Type: Pothole Arch

Classification: Minor
Recorder/Photo: Larry Beck
Date: 2013 June
Span: 10 ft
Height: 8 ft

Separation: N/a
County: San Juan
Latitude: 36.584524
Longitude: -107.654228

(NM-###) is the arch numbering system used by Larry Beck, for the Natural Arch and Bridge Society (NABS). www.flickr.com/photos/archseeker/albums

Page 12 of 14

NM-377



Alcove Arch Type: Classification: Significant Recorder/Photo: Larry Beck 2013 June Date: 10 ft Span: 20 ft Height: Separation: N/a County: San Juan Latitude: 36.584077 Longitude: -107.651684

NM-378



Type: Pothole Arch Classification: Minor Recorder/Photo: Larry Beck 2013 June Date: Span: 6 ft Height: 10 ft Separation: N/a County: San Juan Latitude: 36.585271 Longitude: -107.653367

NM-379



Pothole Arch Type: Classification: Minor Recorder/Photo: Larry Beck 2013 June Date: Span: 10 ft Height: 6 ft Separation: N/a County: San Juan Latitude: 36.585405 Longitude: -107.653108

NM-380 Largo Canyon Arch



Alcove Arch Type: Classification: Significant Recorder/Photo: Larry Beck Date: 2013 June Span: 30 ft Height: 20 ft Separation: N/a County: San Juan 36.588699 Latitude: Longitude: -107.648556

Page 13 of 14

NM-414



Type: Alcove Arch
Classification: Significant
Recorder/Photo: NABS
Date: 2012 May

Span: 14 Height: 10 Separation: N/a

County: San Juan Latitude: 36.581395 Longitude: -107.676812

NM-415



Type: Pothole Arch

Classification: Minor

Recorder/Photo: Judy Wilbur Date: 2013 Oct


Span: 10
Height: 4
Separation: N/a

County: San Juan Latitude: 36.584776 Longitude: -107.654049

Page 14 of 14

South Area

NM-389 Roundy Arch



Alcove Arch Type: Classification: Significant Recorder/Photo: Larry Beck 2013 June Date: Span: 19 ft Height: 12 ft Separation: 1.5 ft County: Rio Arriba Latitude: 36.477901 Longitude: -107.517733

SITE ETIQUETTE

- The arches are hundreds, even thousands of years old. Many are fragile and irreplaceable. Do not climb on the arches.
- The cultural resources (pueblitos and rock art) that you may come across hiking out here are hundreds of years old. They are fragile and irreplaceable. Do not climb on the walls or roofs of any ruins. Do not remove artifacts from the sites. You may examine them, but leave them where you found them. Removal of artifacts is a Federal Crime and punishable by law.
- Do not touch rock art panels. The acids on your skin can damage them.
- · Pack out your trash.
- Your help is needed to preserve these cultural and natural resources for future generations to enjoy. Report any vandalism to the Bureau of Land Management (BLM) hot line at 505-564-7600.

TRAVEL ADVISORIES

- Maps and directions are for information only and are provided "as is" without warranty or any representation of accuracy, or timeliness of completeness.
- A 4-wheel drive, high clearance vehicle is highly recommended, with a full tank of gas.
- Pack a lunch or high energy snacks and bring lots of water.
- Check the weather before heading out. Roads may become impassable when wet.
- Do not cross any washes that have water running in them. You may get stuck or swept away.
- The roads used to access the sites are oil & gas field roads. Be aware of large trucks and keep to the right of the road on hills and blind corners.
- Cell phone service is not available in some areas.
- Visit these sites at your own risk. The BLM, the City of Aztec Visitor Center and their employees are not responsible for injuries or damages to personal property.

REPORT VANDALISM

Report any vandalism to the Bureau of Land Management (BLM) hot line at 505-564-7600.