Page 1 of 11

NM-005



Type: Buttress Arch Recorder/Photo: RJ Pisapia Date: 1994 May

Span: 10
Height: 15
Separation: N/a
County San Juan

Latitude: 36.740145 Longitude: -107.747116

NM-068 Big Fat Arch



Type: Alcove Arch

Recorder/Photo: Tom Van Bebber / Larry Beck

Date: 2008 Apr

Span: 20 Height: 0 Separation: 2

County San Juan Latitude: 36.741741 Longitude: -107.726466

NM-069



Type: Alcove Arch

Recorder/Photo: Jack Arnold / Larry Beck

Date: 2008 Apr Span: 4.5 Height: 3.6 Separation: N/a

County San Juan Latitude: 36.738255 Longitude: -107.732206

NM-070



Type: Pothole Arch

Recorder/Photo: Jack Arnold / Larry Beck

Date: 2008 Apr Span: 10 Height: 9 Separation: N/a

County San Juan Latitude: 36.735229 Longitude: -107.733417

Page 2 of 11

NM-097



Type: Alcove Arch Recorder/Photo: Larry Beck Date: 2008 June

Span: 12
Height: 4
Separation: N/a
County San Juan
Latitude: 36.727229
Longitude: -107.758253

NM-101



Type: Pothole Arch Recorder/Photo: Larry Beck Date: 2003 May

Span: 6 Height: 0 Separation: 5

County San Juan Latitude: 36.737862 Longitude: -107.730889

NM-122



Type: Alcove Arch

Recorder/Photo: Jack Arnold / Larry Beck

Date: 2007 Sept

Span: 16
Height: 6
Separation: N/a
County San Juan

Latitude: 36.737483 Longitude: -107.730422

NM-123 Manzanares Canyon Arch



Type: Pothole Arch Recorder/Photo: Larry Beck Date: 2007 Sept

Span: 12
Height: 10
Separation: N/a
County San Juan

Latitude: 36.737038 Longitude: -107.7309

Page 3 of 11

NM-124 Zak's Arch



Type: Pothole Arch


Recorder/Photo: Jack Arnold / Larry Beck

Date: 2007 Sept

Span: 38 Height: 0 Separation: 4

County San Juan
Latitude: 36.733643
Longitude: -107.730811

NM-125 Two Moons Arch



Type: Alcove Arch Recorder/Photo: Larry Beck Date: 2007 Sept

Span: 10
Height: 4
Separation: N/a
County San Juan
Latitude: 36.736186
Longitude: -107.730471

NM-136



Type: Alcove Arch Recorder/Photo: Larry Beck Date: 2009 June

Span: 15 Height: 0 Separation: 2

County San Juan Latitude: 36.739348 Longitude: -107.739085

NM-180




Type: Fin Arch Recorder/Photo: Larry Beck Date: 2008 Oct

Span: 12 Height: 10 Separation: 8

County San Juan
Latitude: 36.729871
Longitude: -107.756727

Page 4 of 11

NM-181




Type: Fin Arch
Recorder/Photo: Larry Beck
Date: 2008 Oct

Span: 3 Height: 8 Separation: N/a

County San Juan Latitude: 36.729628 Longitude: -107.75679

NM-182



Type: Pothole Arch Recorder/Photo: Larry Beck 2008 Oct

Span: 12 Height: 10 Separation: 4

County San Juan Latitude: 36.729801 Longitude: -107.755901

NM-183



Type: Fin Arch Recorder/Photo: Larry Beck Date: 2008 Oct

Span: 8
Height: 12
Separation: N/a

County San Juan Latitude: 36.731528 Longitude: -107.75145

NM-190



Type: Alcove Arch Recorder/Photo: Larry Beck Date: 2009 June

Span: 20 Height: 10 Separation: 4

County San Juan Latitude: 36.744528 Longitude: -107.767322

Page 5 of 11

NM-191



Type: Pothole Arch Recorder/Photo: Larry Beck Date: 2009 June

5 Span: 3 Height: Separation: N/a County San Juan

Latitude: 36.745272 Longitude: -107.768046

NM-192 Alien Head Arch




Type: Pillar Arch Recorder/Photo: Larry Beck 2009 June Date:

Span: 4 Height: 3 Separation: N/a

County San Juan Latitude: 36.741617 Longitude: -107.769983

NM-193



Alcove Arch Type: Recorder/Photo: Larry Beck 2009 June Date:

8

Span: Height: 4 Separation: N/a County San Juan Latitude: 36.743546 Longitude: -107.765304

NM-194



Fin Arch Type: Recorder/Photo: Larry Beck Date: 2009 June

Span: 8 Height: 4 Separation: N/a

County San Juan Latitude: 36.743256 -107.764317 Longitude:

Page 6 of 11

NM-195



Type: Pothole Arch Recorder/Photo: Larry Beck 2009 June

Span: 15
Height: 6
Separation: N/a
County San Juan
Latitude: 36.740968
Longitude: -107.757474

NM-202



Type: Alcove Arch Recorder/Photo: Larry Beck Date: 2009 June

Span: 12 Height: 3 Separation: 2

County San Juan Latitude: 36.741314 Longitude: -107.727518

NM-272



Type: Fin Arch

Recorder/Photo: Peter Jamieson/Gwenda Ferris

Date: 2011 July

Span: 7
Height: 4
Separation: N/a

County San Juan
Latitude: 36.745018
Longitude: -107.769159

NM-273



Type: Fin Arch

Recorder/Photo: Peter Jamieson/Gwenda Ferris

Date: 2011 July Span: 4.5 Height: 2

Separation: N/a County San Juan Latitude: 36.745524

Longitude: -107.770916

Page 7 of 11

NM-274



Fin Arch Type:

Recorder/Photo: Peter Jamieson/Gwenda Ferris

Date: 2011 July

21 Span: Height: 4 Separation: N/a

County San Juan Latitude: 36.74388 Longitude: -107.765154

NM-310 Hole-In-One Arch



Fin Arch Type:

Recorder/Photo: Nicholus Terzakis

Date: 2012 May

Span: 5 Height: 3 Separation: N/a

County San Juan Latitude: 36.728668 Longitude: -107.759373

NM-334




Fin Arch Type: Recorder/Photo: Larry Beck

Date: 2012 Aug Span: 9

Height: Separation: N/a County San Juan Latitude: 36.733137 Longitude: -107.774759

6

NM-335



Type: Pillar Arch

Recorder/Photo: Perry Whetstone

Date: 2012 Aug

Span: 4 Height: 3 Separation: N/a

County San Juan Latitude: 36.738742 -107.732303 Longitude:

Page 8 of 11

NM-336



Type: Buttress Arch

Recorder/Photo: Perry Whetstone/Larry Beck

Date: 2012 Aug

Span: 10 Height: 3 Separation: N/a

County San Juan
Latitude: 36.725411
Longitude: -107.767533

NM-337



Type: Fin Arch


Recorder/Photo: Perry Whetstone/Larry Beck

Date: 2012 Aug

Span: 7
Height: 3
Separation: N/a

County San Juan Latitude: 36.72647 Longitude: -107.766076

NM-345



Type: Fin Arch Recorder/Photo: Larry Beck Date: 2012 Sept

Span: 5 Height: 1.5 Separation: N/a

County San Juan
Latitude: 36.726025
Longitude: -107.772548

NM-411



Type: Pothole Arch Recorder/Photo: Larry Beck Date: 2013 Sept

Span: 8
Height: 4
Separation: N/a

County San Juan Latitude: 36.732495 Longitude: -107.74726

Page 9 of 11


NM-412



Type: Pothole Arch Recorder/Photo: Larry Beck Date: 2013 Sept

Span: 4
Height: 4
Separation: N/a
County San Juan
Latitude: 36.732498
Longitude: -107.747176

NM-413



Type: Buttress Arch Recorder/Photo: Larry Beck Date: 2013 Sept

Span: 5
Height: 4
Separation: N/a
County San Juan
Latitude: 36.732882
Longitude: -107.751455

NM-421 Highway 64 Arch



Type: Buttress Arch Recorder/Photo: Larry Beck Date: 2014 June

Span: 10
Height: 12
Separation: N/a
County San Juan
Latitude: 36.736516
Longitude: -107.709604

NM-422



Type: Pothole Arch Recorder/Photo: Larry Beck Date: 2014 June

Span: 22
Height: 7
Separation: N/a
County San Juan
Latitude: 36.737014
Longitude: -107.711044

Page 10 of 11

NM-459



Type: Alcove Arch Recorder/Photo: Larry Beck Date: 2015 June

Span: 27
Height: 15
Separation: N/a
County San Juan

Latitude: 36.741308 Longitude: -107.747342

NM-471



Type: Pothole Arch Recorder/Photo: Larry Beck 2015 June

Span: 10 Height: 6 Separation: N/a

County San Juan
Latitude: 36.74054
Longitude: -107.746827

NM-472



Type: Pothole Arch Recorder/Photo: Larry Beck Date: 2015 June

Span: 17
Height: 3
Separation: N/a
County San Juan
Latitude: 36.744062
Longitude: -107.759927

NM-541



Type: Fin Arch
Recorder/Photo: Larry Beck
Date: 2017 May

Span: 6
Height: 2
Separation: N/a

County San Juan
Latitude: 36.736784
Longitude: -107.784852

Page 11 of 11

SITE ETIQUETTE

- The arches are hundreds, even thousands of years old. Many are fragile and irreplaceable. Do not climb on the arches.
- The cultural resources (pueblitos and rock art) that you may come across hiking out here are hundreds of years old. They are fragile and irreplaceable. Do not climb on the walls or roofs of any ruins. Do not remove artifacts from the sites. You may examine them, but leave them where you found them. Removal of artifacts is a Federal Crime and punishable by law.
- Do not touch rock art panels. The acids on your skin can damage them.
- Pack out your trash.
- Your help is needed to preserve these cultural and natural resources for future generations to enjoy. Report any vandalism to the Bureau of Land Management (BLM) hot line at 505-564-7600.

TRAVEL ADVISORIES

- Maps and directions are for information only and are provided "as is" without warranty or any representation of accuracy, or timeliness of completeness.
- A 4-wheel drive, high clearance vehicle is highly recommended, with a full tank of gas.
- Pack a lunch or high energy snacks and bring lots of water.
- Check the weather before heading out. Roads may become impassable when wet.
- Do not cross any washes that have water running in them. You may get stuck or swept away.
- The roads used to access the sites are oil & gas field roads. Be aware of large trucks and keep to the right of the road on hills and blind corners.
- Cell phone service is not available in some areas.
- Visit these sites at your own risk. The BLM, the City of Aztec Visitor Center and their employees are not responsible for injuries or damages to personal property.

REPORT VANDALISM

Report any vandalism to the Bureau of Land Management (BLM) hot line at 505-564-7600.