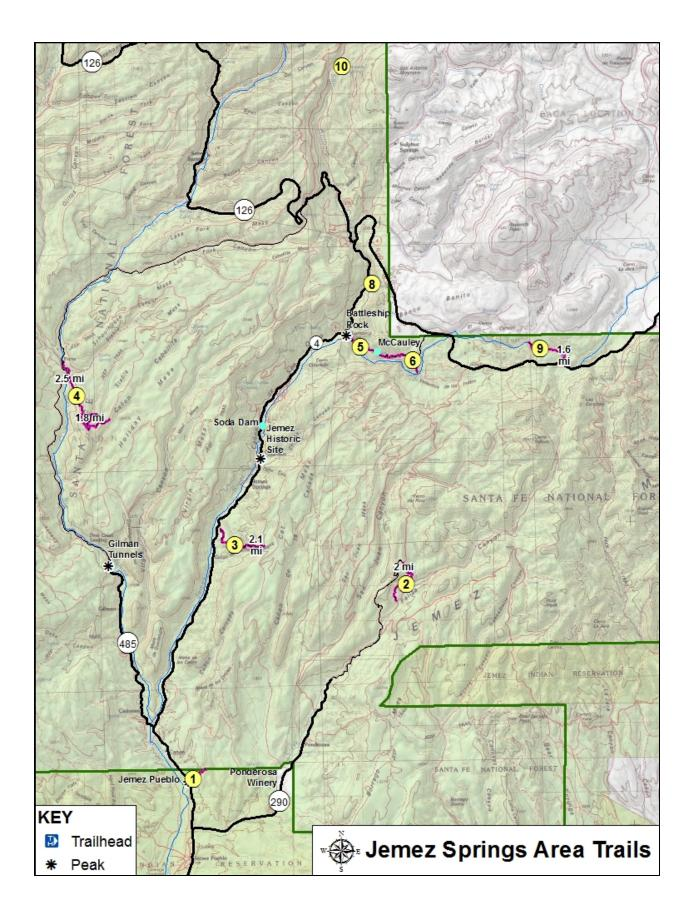


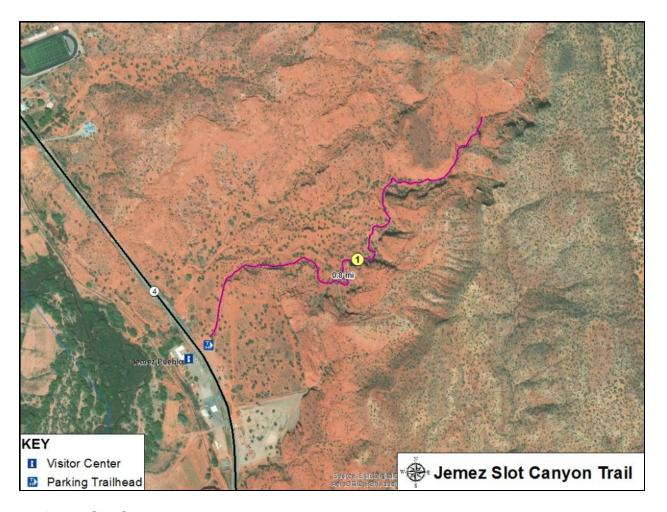


Jemez Springs Area Trails

Мар	Trail Name	Difficulty	Route Type	Distance	Elev. Gain
1	Jemez Slot Canyon	Easy	Out & Back	1.6 mi / 2.6 km	160 ft
2	Goblin Colony Trail	Easy	Out & Back	4.0 mi / 6.6 km	-
3	Cat Mesa Trail	Moderate	Out & Back	4.2 mi / 6.8 km	1,325 ft
4	Stable Mesa Trail	Moderate	Out & Back	5.0 mi / 8.0 km	1,130 ft
5	McCauley Hot Springs (West Trail)	Moderate	Out & Back	3.4 mi / 5.4 km	810 ft
6	McCauley Hot Springs (East Trail)	Moderate	Out & Back	3.2 mi / 5.2 km	-
7	Jemez Falls Trail	Easy	Out & Back	0.6 mi / 1.0 km	120 ft
8	Spence Hot Springs Trail	Easy	Out & Back	0.6 mi / 1.0 km	120 ft
9	East Fork Trail	Easy	Out & Back	3.2 mi / 5.2 km	120 ft
10	San Antonio Hot Springs	Moderate	Out & Back	0.6 mi / 0.8 km	400 ft

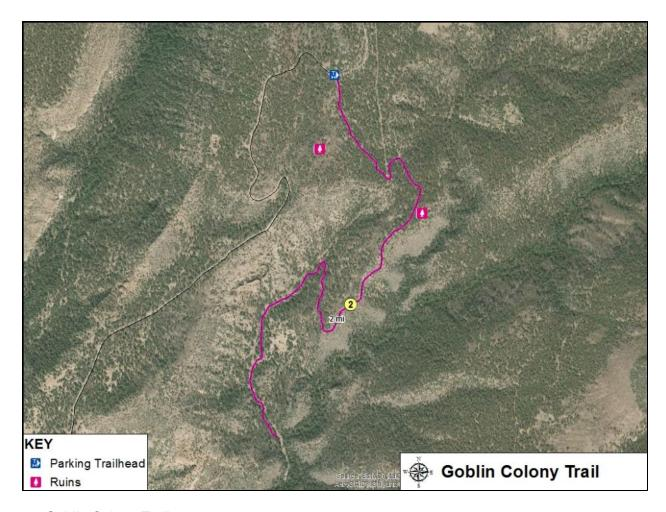
Trail Difficulty provided by Alltrails.com



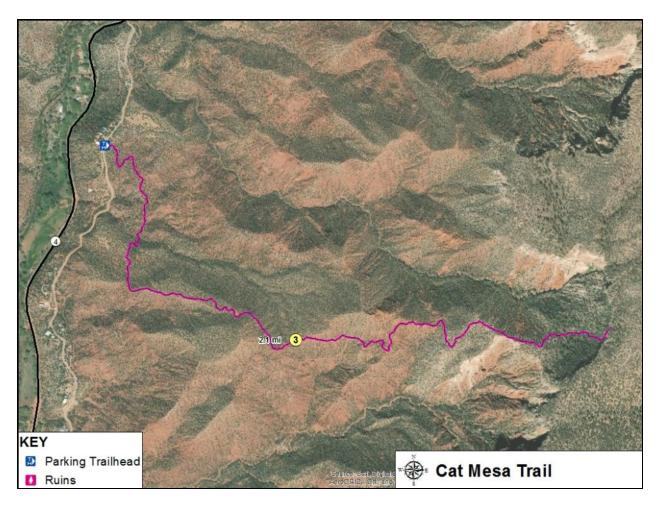


1. Jemez Slot Canyon

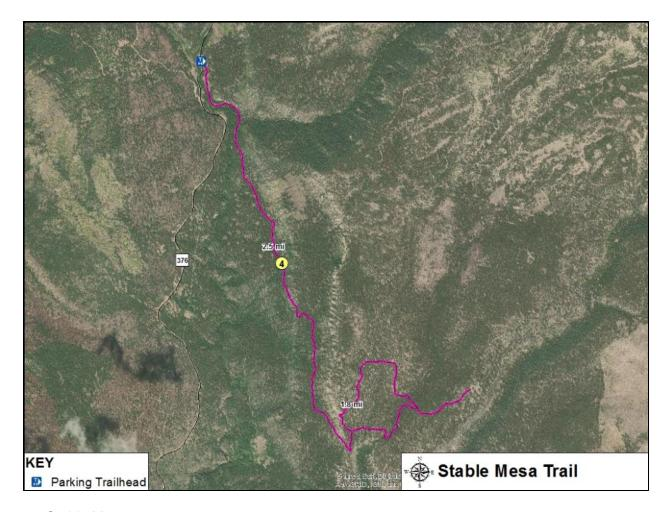
Beautiful long slot which is 80 ft deep. There is an upper slot if you are comfortable with some real climbing. Leave the end of the formal trail and walk in to see. This slot is on Jemez Pueblo Lands, so please pay for your permit across the street at the Jemez Pueblo Visitor Center.



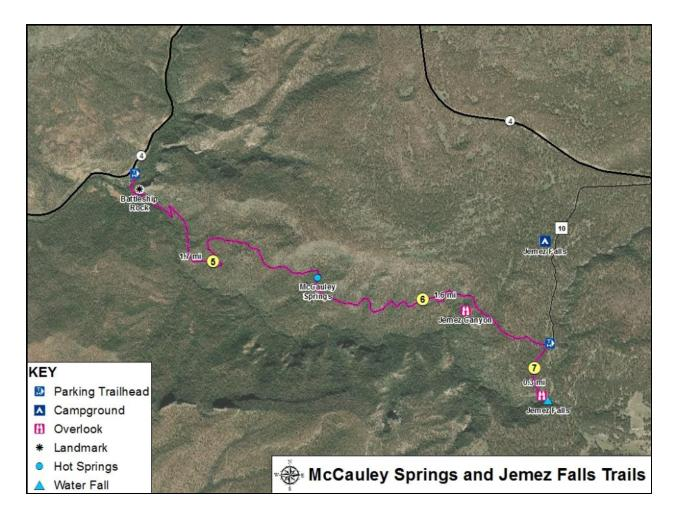
2. Goblin Colony Trail
This easy trail takes one to assorted spires / hoodoos called the Goblin Rocks or Colony.
Look closely at some of the volcanic tuff rocks and you may find petroglyphs.



3. <u>Cat Mesa Trail</u> Low traveled trail form Hwy 4 to the base of Cat Mesa.



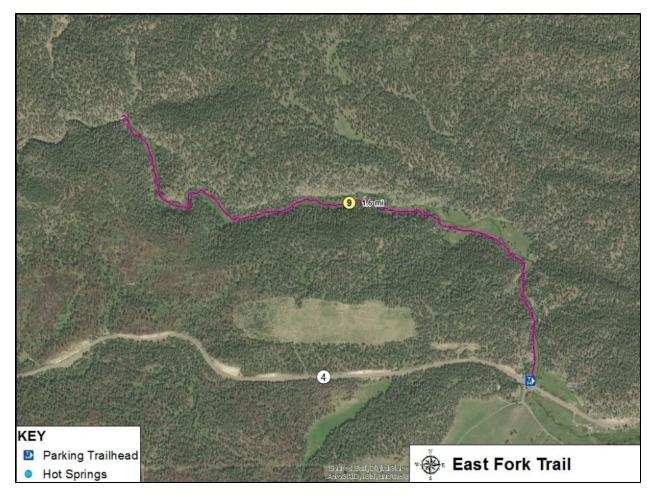
4. <u>Stable Mesa</u>
Access to the trail is closed from December to April. Trail is not maintained so can be difficult to spot in areas. Offers nice views and an occasional small natural arch.



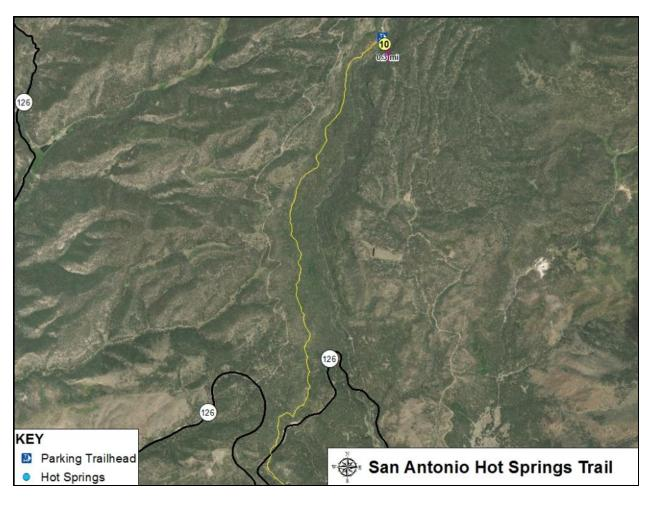
- 5. <u>McCauley Springs West Trail</u> West approach from Battleship Rock off of Hwy 4.
- 6. <u>McCauley Springs East Trail</u> East Approach from Jemez Falls Campground, less steep than the west approach.
- 7. <u>Jemez Falls Trail</u> Short trail to overlook to view Jemez Falls.



8. <u>Spence Hot Springs Trail</u>
Short trail to Spence Hot Springs which is a favorite springs in the area, often packed by midday.



East Fork Trail
 Easy trail along the East Fork of the Jemez River. This fork of the river is where Jemez Falls resides.



10. <u>San Antonio Hot Springs Trail</u>
Short trail to San Antonio Hot Springs. Drive of approximately 5.0 miles on dirt road, but a less populate hot spring.